




Height: 1.5m Date & Time: 08/08/2022 14:33



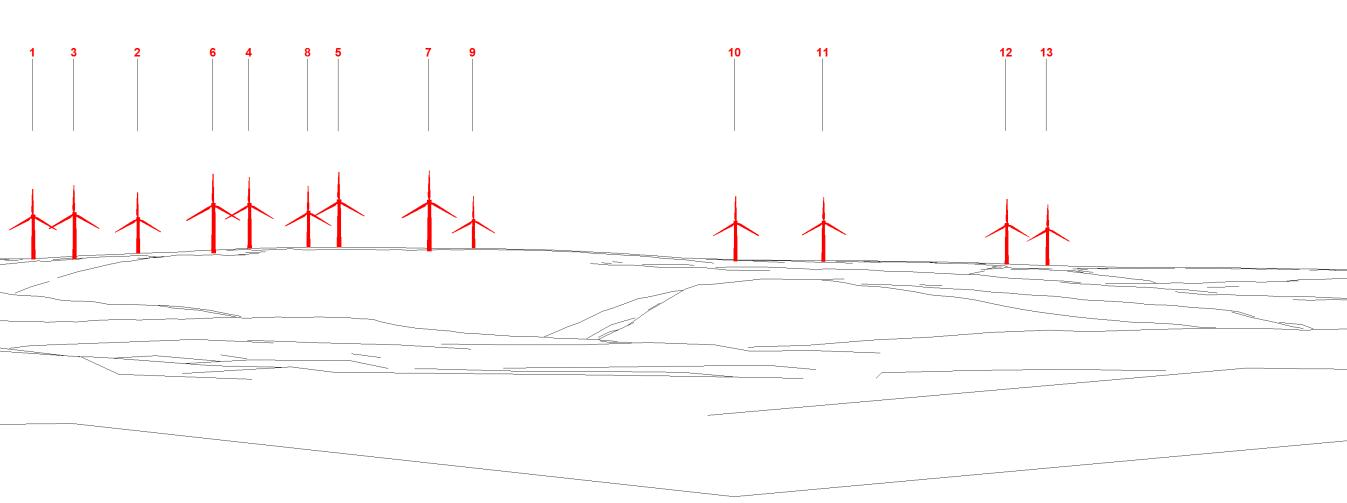
Drawing number P22-0725.100



Viewpoint Information

OS Reference: E319456 N200483 Ground level: 301m (AOD)

Distance to nearest turbine: 5742m (T7) Bearing to centre of photograph: 112.88°




Angle of view: 53.5° (planar) Principal distance: 500mm Paper size: 841 x 297 mm (half A1) Correct printed image size: 820 x 260mm

Camera: Canon EOS 6D Mark II Lens: 50mm Fixed Focal Lens Height: 1.5m Date & Time: 08/08/2022 14:33



KEY: Proposed Mynydd Maen Wind Farm

(Sheet B) Figure 5.45 VIEWPOINT 9: Pen-y-fan Pond Country Park Drawing number P22-0725.100



Viewpoint Information

OS Reference: E319456 N200483 Ground level: 301m (AOD) Distance to nearest turbine: 5742m (T7) Bearing to centre of photograph: 112.88° Angle of view: 53.5° (planar) Principal distance: 500mm Paper size: 841 x 297 mm (half A1) Correct printed image size: 820 x 260mm

MYNYDD MAEN WIND FARM

Camera: Canon EOS 6D Mark II Lens: 50mm Fixed Focal Lens Height: 1.5m Date & Time: 08/08/2022 14:33



(Sheet C) Figure 5.45 VIEWPOINT 9: Pen-y-fan Pond Country Park Drawing number P22-0725.100