

Existing View		How I the shift of	n hannaltan da an
TWYN HYWEL	1	•	
Cumulative Wireline Dra	awing		
Viewpoint Information	OS Reference: E332116 N191635 Ground level: 51m (AOD)	Distance to nearest turbine: 7942m (T13) Bearing to centre of photograph: 312.3°	Angle of view: 90° (Principal distance: 5

MYNYDD MAEN WIND FARM

Angle of view: 90° (cylindrical) Principal distance: 500mm Paper size: 841 x 297 mm (half A1) Correct printed image size: 820 x 260mm







Camera: Canon EOS 6D Mark II Lens: 50mm Fixed Focal Lens Height: 1.5m Date & Time: 09/08/2022 10:10

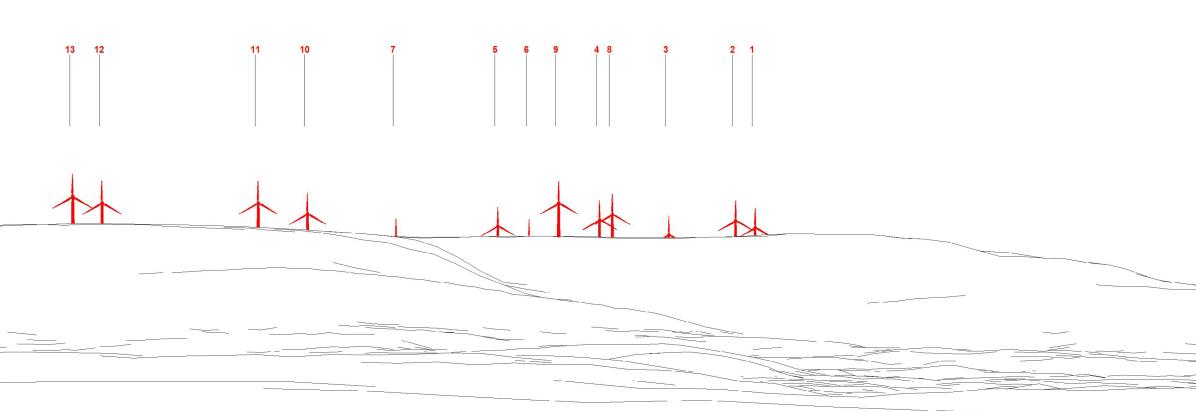
Figure 5.54 VIEWPOINT 18: Lodge Hill, Caerleon Drawing number P22-0725.100

Viewpoint Information	OS Reference: E332116 N191635	Distance to nearest turbine: 7942m (T13)	Angle of view: 53.5°
Wireline Drawing			

Ground level: 51m (AOD)

Bearing to centre of photograph: 312.3°

Angle of view: 53.5° (planar) Principal distance: 500mm Paper size: 841 x 297 mm (half A1) Correct printed image size: 820 x 260mm



Camera: Canon EOS 6D Mark II Lens: 50mm Fixed Focal Lens Height: 1.5m Date & Time: 09/08/2022 10:10



KEY: Proposed Mynydd Maen Wind Farm

(Sheet B) Figure 5.54 VIEWPOINT 18: Lodge Hill, Caerleon Drawing number P22-0725.100



Viewpoint Information

OS Reference: E332116 N191635 Ground level: 51m (AOD) Distance to nearest turbine: 7942m (T13) Bearing to centre of photograph: 312.3° Angle of view: 53.5° (planar) Principal distance: 500mm Paper size: 841 x 297 mm (half A1) Correct printed image size: 820 x 260mm Camera: Canon EOS 6D Mark II Lens: 50mm Fixed Focal Lens Height: 1.5m Date & Time: 09/08/2022 10:10



(Sheet C) Figure 5.54 VIEWPOINT 18: Lodge Hill, Caerleon Drawing number P22-0725.100