Section 38 Commons Act 2006 Application

2006 Application Appendix D

Register of

respect of any land described in the land section does not necessarily indicate that the freehold of that land is registered under those Acts.

Regularition automity: monouthestine

OWNERSHIP SECTION-Sheet No. 1.

		12	4
	2	3	
No. and date of entry	No. and date of application	Name and Address of person registered as owner	Particulars of the land to which the regi
` 1	480	Richard Hambury Tenison, Pontypool Park Estate, Pontymoile, Pontypool, Mon.	Ownership claimed over part coloured red.
16th August	26th June	MOIIe	corom or rea.
1968	1968		
2	793	Jesse Robert Rennie, Twatley Manor, Malmesbury, Wilts.	Ownership claimed over w
and January	15th December		unit. Harry tal
1970	1969		
		The Registration at Entry No.2 above is in conflict with the Registration at Entry No.1 above in the ownership section of the Register of Common Land register unit No.C.L.25 and each of the registrations is to be treated as an objection to the other to the extent of the conflict.	
3	811	Trustees of Llanover Estate(W.H.Vaughan & L.H.Marshall), Llanover Estate Officer23 A Gold Tops, Newport, Mon.	Cwnership claimed over pa funit edged in blue.
2nd Jan 1970	30,12,69		
		The Registration at Entry No.3 above is in conflict with the Registration at Entry No.2 above in the register ownership section of the Register of Common Land register unit No.C.L.25 and each of the registrations is to be treated as an objection to the other to the extent of the conflict.	
		The registration at entry No habore 1 1st October 1970	king undisput
		The registration at entry NO. 3 abo on 1st august 1972.	re being unde
		The bourcous bommencine, has derested	aft Dot Or
4		the boureous formations, now derested.	chall for alligoral of

Register unit No.CL.25. Edition No. 斗

See Overleaf for Notes

fley of the second of

gistration applies

of the land described in this register unit,

whole of the land described in this registe.

Bus and there are released in free case

part of the land described in this register

ted became final on

lesputed became fina Park Sotate are the owner

No. u., date of note No. and date of note Notes Notes 11.11.70 The objection N.C. 114 of M. R. H. Handung - Lunson Portyfool Park Bitate Portyfool detect 30 the September 1970 is noted in respect of entry N.C. 2 in this section 18 11.70 He objection he made of the Alican Estate 250 Gold of the fold dated 29th September 1972 is noted in respect of entry Ne 2 in this section.

LAND SECTION-Sheet No.

of entry	Description of the land, reference to the register map, registration particulars, etc.
CL 25	The tract of about 1,570 acres called MYNYDD MAEN AND MYNYDD LLWYD COMMON in the parishes of ABERCAN
30. 9.67.	line inside the boundary on sheet 48, 49, 57 of the register map and distinguished by the number of this regi
	Registered by the registration authority without application. (Registration provisional).
9 8.86	This regretration unit became final subject to the each
	attacked to objection NO. 113 made by Party pool Park Forta
	This registration unit became final subject to the each attacked to objection NO. 113 made by Partypool Park Forta decision duted 28ee July 1986.

Edition No.	1	
See Overleaf		
for Notes		

ARN AND PANTEG as marked with a green verge ister unit.

Lusion of the land te bournon bournessem

No. u... date No. and date of note Notes of note Notes 15 de June 1 1970 The objection Ab 6. of the British Steel Borporation the baft ansens Square, Tobles Vole doted 400 June 1970 is noted in respect of the registration in this section (they do with) 27.10-70 The objection NO. 45 of the Torestry Commission Otherschill House bardiff dated 3rd September 1970 10 noted in respect of the registration in this sicher 571-70 The objection Nr. 91 of the Italional Toal borard daled 29th September 1970 is noted in respect of the registration in this pection 11-11-70 The objection NO113 of Mr. R. H. Hanbury- Tenison Pontyfool Park Estate dated 30 & September 1970, is noted in respect of entry No. 1 in this section. The application dated 15th February 1968 made by the Mynydd Maen Commoners Association for the registration of land as Common Land is noted.

1.

Register of Rights over Common

RIGHTS	S SECTION-Sh	ieet No. I.		See Overleaf for Notes
No. and date	2 No. and date of application	3 Name and address of every applicant for registration, and the capacity in which he applied	4 Particulars of the right of common, and of the land over which it is exercisable	5 Particulars of the land (if any) to which the right is attached
. 1	30	William John Harās, Khyswg Ganol	To graze -	byswg Ganol Farm, Abercarn, Mon. 112 acces.
18th October	28th June		thyswg Ganol . aca and Pen-y-Pant Sorra, . berearn.	O.1. Hee. 113.213, 24 Part ST 29 NW. 2.61, 3.52, 2163, 3.55, 3.60, 3203, 327 Watched and an alon 2204, 3.7, 71, 96, 3.15, 3.1, 3.50, 31
1968	1968	Esther Christianna Marás, (Mife),	Part ST 29 IN.	253, 185, 217, 21, 7. 5, 2240, 50
		See Entry No 27	being part of the land described in this register uni	2130,2127,1333,2220, 11,2135,2133,2136, 11, 2137, 1
,1 2	103	James John Lewis, Cefn-rhos-y-bedd		2143,2144. Cefn-rhos-y-bedd Uchas, Crumlin, mon.
lst March	28th Feb.		250 sheep including lambs and 10 cattle over the	42 acres.
1968	1968	Cookile in DC	whole of the land described in this register unit. ST 29 NW, ST. 29 NE.	
. 3	1.04.	John Henry Haines, Typwll Farm,	To graze -	Typwll Farm, Pant Side, Newbridge, Mon. 3 same.
lst Harch	28th Feb.	Pant-Side, Newbridge, Mon. Owner/		Gnoll """ 20 seror.
1968	1968	See Satery No. 24	fern, over the whole of the land described in this register unit.	40 aores forest
- 4	105	Line a njamin Edwards, Pant Farm,	To graze -	Pant Farm, Newbridge, Hon. 75.5 acres.
lst Merch	28th Feb.		250 sheep and laubs end wothers, over the whole of	
1968	1968	Sec Sabay No. 30	the land described in this register unit. ST 29 NW, ST 29 NE.	
5 5	106	Thomas Rees Collins, Penrhwgwain		Penrhiwgwain Farm, Abercarn, Mon. 56.301 scres.
lst March			460 sheep including lambs, 10 cattle, right to cut	pt.1876, 1375, 1877, 2068, 1861, 1860, 1859, 2073, pt.20 2067, pt.2066, 2065, 1362, 1363, 1864, 2064, 1365, pt.18
1968	1968			1873, 1866, 1870, 1864, 1871, 1372, 1871, 1879, 1881, 18 1932, 1367, 2082, 2063, 2073, 2077, pt. 2063.
7 6	107	David Leslie Lewis, Rhyswg Fawr Farm	n, To graze -	Rhyswg Fawr Farm, Cwacarn, Mon. 125.5 acres.
lst March	28th Feb.		500 sheep including lambs, 20 cattle rights for cutting	
1968	1968	See Intry NO. 52	fern and rushes, over the whole of the land described in this register unit. ST 29 NW, ST 29 NE.	
7	108	Thomas John Davies, Penycasau Farm,	To graze -	Penycaeau Farm, Crumlin, Mon. and Coed Cae Watkin David.
lst March 1968		0 0 1 . 00	500 sheep including lambs, 10 cattle, right to cut rushes and fern, over the whole of the land described in this register unit.	89% acres. Holding No. 6/19/9.

Edition I	No.
-----------	-----

18.11 70 The objection No 144 of the Llonover Estates Ltd. 239 land compression to the registration of any Notes. 15th June 1970 in respect feeting No 11 in this so ton has effect as an objection to any reguliation (when ever whole) under 19 11-10 The objection No 1113 of the Hanne, listerte still and Gold help the fort dailed 27th Safe be 1770 with in respect of entry NO. 7 in this webs Jealion 4 Of the Country Register at 1965 of any ights over that hard 21-10.70 Weny objection to the registration of any land 19-11-70 He objection NO 1146 of the flanese i Solates Hel. S. Gold Top. Newfort dated are September 1170 is noted in risfect of entry No Sin This sector comprised in this register unit has effect as an objection to any registration (Wherever reade) under Section 4 of the Commons legistration act 1965 of any rights are that land. 19-11-70 The objection No 1107 of the Humose State still Ba Gold Tops Newford dated 29 to September 1972 which we reafed of entry No. 1 in this section. 30-10-70 The objection NO.83 of W.J Hards Rhiping Ganol Farm burnearn dated 24th September 1970 is noted in respect opentries 8, 14, 17 in this section 19-11-70 He objection No 148 of the Hanover Setate Ital 23a Gold Jops Newfort dated 29th September 1770 ... Noted on respect yentry NO R3 on thes arctic 5-4-70 Every objection to the registration of any land comprised in this registion to effect as in objection to any registration (whereast reade) individent of the Immions Systemion act 19.11-70 He dyection No 149 of the Humore, Estates Itd, R3n Gold Top Newfort dated at & Septenler 1970 is Noted in respect of entries 8 14, 15, 16, 17, 18, 19, 80, R1, R2, R4, R6 in this section 1965 of any rights over that land. Every objection to the registration of any land 11-11-70 comprised in this register unit has effect as an objection to any registration (whenever reade) ander Section 4 of the bours registration act 1965 of any rights wer that land. 18:11.70 The dyrection Nr. 143 of the Hanoner Estate 232 Gold Top Renfort is notion in sector of interes 2,07,10 ministrepon.


COMMONS REGISTRATION ACT 1965

NOTE: This section contains the registration of every right of common registered under the Act as exercisable over the whole or any part of the land described in the land section of this register unit.

Register of Rights over Common.

RIGHTS SECTION-Sheet No. 2.

1 No. and date of entry	2 No. and date of application	3 Name and address of every applicant for registration, and the capacity in which he applied	4 Particulars of the right of common, and of the land over which it is exercisable	5 Particulars of the right is at
8	109	ton 1d Hos chas, Chapel Buildgo Farm,	To graze -	Rhyswg Fac
lst Larch	23th Feb.	Common Inn. Donant. Sec Entry N.C. 34	80 sheep induding lambs, over the whole of the land described in this register unit. ST 29 HZ, ST 29 NE.	13.106 nor
9	110	Lewis Bros Donald Eloct Lewis &	To graze -	Cillonyad
lst March	28th Feb.	Denis Wendel Lucia, Cillonydd Farm,	800 sheep including lambs, 20 cattle, 20 ponies, right	
1968	1968	Newbridge, Ion. Owner/Occupier. Sec. Sutan No. 35	to cut bracken and rushes, over the whole of the land ST 29 Na, ST 25 NE. (described in this register unit	
^{>} 10	111		To graze -	Glanshon 1
lst March	28th Feb.	abarcana, hion.	900 sheep including lambs, 20 cattle, 12 ponies, righ	Hafod Fach
1968	1968	See Entry No. 36a	to cut rushes and fern, over the whole of the land described in this register unit. SR 29 MW, ST 29 NE.	1110, 110 2069, 1853 (2) 0.3. 1092, 105
1 11	112	John Herbert, Cefn-rhos-y-bedd,	To graze -	1993; 199 Cefn-rhos-
lst March	28th Feb.	Crumlin, Mon. Tenant.	250 sheep including lambs, right to cut rushes and	Ysgoborwer
1968	1968	See Entry No. 37	ferm, over the whole of the lend described in this register unit. ST 29 NW, ST 29 NE.	
/ 12	113	La Lilliam Davies, Old Crumlin	To graze -	Old Crumli
1st March	28th Feb.	Farm, Crualin, Mr. Newport, Non.	150 ewcs plus followers, 10 cattle, right to cut	
1968	1968	See triby No. 38	rushes and fern, over the whole of the land described in this register unit. ST 29 NW, ST 29 NE.	
- 13	114		To graze -	Blaengwrne
lst March	28th Feb.	Farm, Crumlin, Nr. Newport, Mon.	550 sheep including lambs, 20 cattle, 10 ponies, right to cut rushes and fern, over the whole of the	
1968	1968	Owner/Occupier. See Latry No. 39	land described in this register unit. ST 29 NW, ST 29 NE.	
14	115	Vincent Otto Lloyd, "Maesderwen",	To graze -	Abercarn F
lst March	28th Feb.	Cwmcarn, Mon. Tenant.	200 sheep, over the whole of the land described in this register unit.	29 acres.
1968	1968	Sec Sitay No. 40	ST 29 11, ST 29 11.	() (A



d Farm, Newbridge, Mon. es. Holding No. 60/19/\$5

A Farm, Abercarn, Mon. (1) 74.716 mores ach Farm, Newbridge, Mon.(2) 57.300 scres 5. Noss 1135, 1421, 1420 plus, 1135, 1106, 1109 1107, 1108, 1132, 1131, 1133, 2070, 2071, 2072, 255, 1357, 1356 5. Nos. 1039, 1090, 1095, 1096, 1097, 1138, 1091 1039, 1109, 1101, 1093, 1103, 1092, 1088, 1105, 10 55-y-bedd Farm, Crumlin, Mon. Wen Farm, Newbridge, Mon.

din Farm, Crumlin, Mr. Newport, Mon.

ney Farm, Crumlin, Nr. Newport, Mon. 103 acred.

Fawr, Cwacarn, Mon.

0.0. Nos. 2340;2343;2281;2280;2347;2330a;
 2339.

No. an. late of note No. and date of note Notes Notes See Note ' on Sheet 1 ofster Section . - 2 .. ι, 1-1.5 11 11 11 é . 3 . • ... 10 • • . . t * . . . 14 11 12 4 • • 12 10 •• 5 ۰. 1 . 1.1 t i le: * ' . . 11 5.1 • . . . 11 .. • . 1.6 (.) ... 1. ... 15 • • 1.5 · · 10 ; : 11 :1 . . . • 1 .. 11 . 10

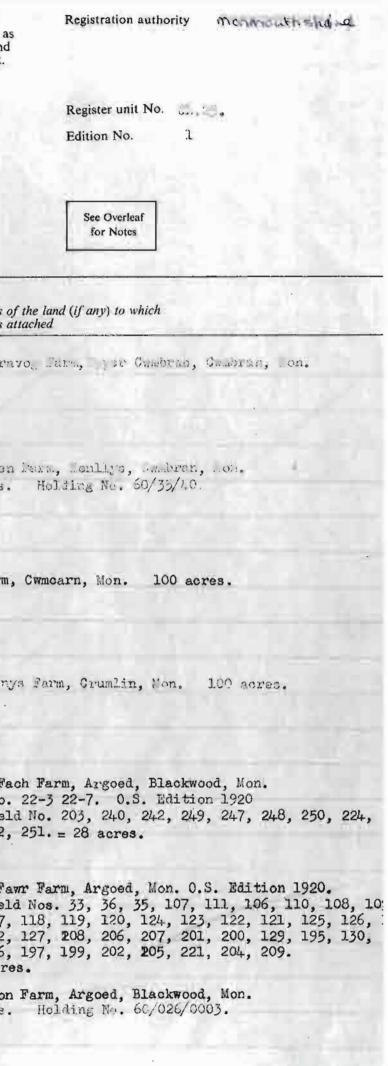
-• **COMMONS REGISTRATION ACT 1965**

NOTE: This section contains the registration of every right of common registered under the Act as exercisable over the whole or any part of the land described in the land section of this register unit.

Register of Rights over Common

RIGHTS SECTION-Sheet No.

1 No. and date of entry	2 No. and date of application	3 Name and address of every applicant for registration, and the capacity in which he applied	4 Particulars of the right of common, and of the land over which it is exercisable	5 Particulars of the right is a
15	151	Philip Ivor Lloyd, Gelli Cravor	20 grase -	Gelli Cra
Stu Lay	6th May	Fers, Upper Cumbran, Cambran,on.	100 sheep over the whole of the land described in	10
1968	1968	See Satry No. 41	this register undt. Sheet Nos. 32 29 F., 41 29 13, 21 29 30.	196
×~ 16	1.61	william Menry Moberts and Lewis Joh	n lo graze -	ູ −r ₀ −ນອກ
6th Nay	6th Lay	Roberts, Ty-ry-wen Sara, Menllys,	300 sheep including labs and 10 cattle over the whole of the land described in this registor unit.	71 acces.
1968	1968	Cumbran, Lon. Owner/Occupier.	Gleot Fos. SJ 29 N., M. 29 E., W. 25 S	
» 17	258	See thing No. 4/ Bric Burge, Mill Far, Gwasarn,	To graze -	Mill Farm,
5th June	31st May	Mon. Owner/Occupier.	140 sheep excluding lambs, 4 cattle, 3 ponies over	
1968	1968	See Entry No. 41	the whole of the land described in this register unit. Sheet Nos. ST 29 NW, ST 29 NE, ST 29 SW.	
> 18	314	Gary Groucott, Hafodyrynys Farm,	fo graze -	Hafodyrynj
2nd July	14th June	Cimilan Mon. Owner.	70 breeding ewes over the whole of the land described	
1968	1968	See Estin No. 41	L this register unit. Theet Hos. SP 20 TM, ST 20 TM, 17 29 5	
19	414	Messrs John Dillwyn Thomas, Jnr. &	To graze -	Gwrhay Fa
10th July	26th June	Ivor Malcoln Thomas of Gwrhay Fawr	30 sheep over the whole of the land described in this register unit.	Sheet No. 0.S. Fiel 223, 222,
1968	1968	San Shar An 4/	Sheet Nos. ST 29 NW, ST 29 NE, ST 29 SW.	
¥ 20	415	John Dillwyn Thomas, Gwrhay Fawr	To graze -	Gwrhay Fa
10th July	26th June	Fach, Argoed, Blackwood, Mon.	145 sheep over the whole of the land described in this register unit.	0.S. Fiel 112, 117, 131, 132,
1968	1968	Owner/Occupier.	Sheet Nos. ST 29 NW, ST 29 NE, ST 29 SW.	194, 196, 145 acre
- 21	481	Ivy Winifred Bowditch, Twyn Simon		Twyn-Simon 100 acres.
14th August	26th June	Farm, Argoed, Blackwood, M n.	160 sheep (including lambs), 10 cattle, 2 ponies, ove	r
1968	1968	Owner/Occupier.	the whole of the land described in this register unit Sheet Nos. ST 29 NW, ST 29 NE, ST 29 SW.	1



No. an. .iate of note No. and date of note Notes Notes lee note ! or fleet ! of the feeter . 2 . ÷. ... " 3 11 14 14 4 . 4 ... 15 .. C ... + 2 . . ÷ i . . r i f1 • 1 1. ι . 1 1. . . 12 6.6 , 1 . . 22 1 . 10 6.5 ut . . 11 15

soundte régionner é

A DECK AND A DECK AND A DECK

and the second sec

-

NOTE: This section contains the registration of every right of common registered under the Act as exercisable over the whole or any part of the land described in the land section of this register unit.

Register of RIGHTS OVER CONTRON

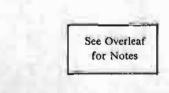
RIGHTS SECTION-Sheet No. 4.

1 No. and date of entry	2 No. and date of application	3 Name and address of every applicant for registration, and the capacity in which he applied	4 Particulars of the right of common, and of the land over which it is exercisable	5 Particulars of the right is at
22 17th Sept. 1968	678 25th August 1968	Tom William Arthur ilcox, Gellypis- tyll, Tranch, Pontypool, Mon. Owner See Patry No-41		Little Gel (1920 Edi 1663, 166 Wentsland (1920 Edi (7.325 ac
				Upper Gell (1920 Edi 7559, 790
23 20.8.69	722 23.7.69	The Secretary of State for Wales per Forestry Commission Churchill House, Churchill Way Cardiff Guing and Lt-/	To graze 380 sheep over the whole of the land described in this Register Unit	Thyswg Fared on pl
24 20.8.69	723 23•7•69	The Secretary of State for Wales per Forestry Commission, Churchill House, Churchill Way Cardiff See Entry NO. 41	To graze 1,750 sheep over the whole of the land described in this Register Unit	Trwyn, Ysg verged red
25	812	Trustees of Llanover Estate. Owners.	To Graze:- 1. 460 sheep including lambs, 10 cattle.	1. Penrhi 2. Pen-y-
2nd Jan 1970	30.12 .6 9	23 Gold Sop Auport. Soo Satting by	 2. 500 sheep including lambs, 10 cattle. 3. 250 sheep including lambs, 10 cattle 4. 150 sheep including lambs, 10 cattle 5. 250 sheep including lambs, 10 cattle 5. 250 sheep including lambs, 10 cattle over part of the land described in the register unit edged red and marked 'E' on plan. 	3. Cefn-R 4. Old Cr 5. Pant F
-26	819	Mr.R.H.Hanbury-Tenison, Pontypool		- 1. Land
2nd Jan 1970	31.12.69	Pontymoile, Pontypool, Mon.	 50 sheep and 3 cattle and the right to cut rushes and fern over the whole of the land described in this register unit. TOO sheep over the whole of the land described in this register upit. 	2. Gelli
			To grave 65 ewes over that part of the unit land of which the Richard Hanbury- Tenison is not the registered owner.	
	10	5 10 J 10 J 1		

Form 3



Register unit No. CL. 25. 1. Edition No.



of the land (if any) to which attached

ellypistyll Farm, Tranch, Pontypool. 0.S. Nos. Edition), 1629, 1658, 1659, 1660, 1660A, 1662, 1664, 1665, 2053, 2057, 2067. (31.344 acres). Ind Fields, Pantygasseg, Pontypool. 0.S. Nos. Edition), 2081, 2083, 2085, 2085A, 2086, 2087. acres).

llypistyll Farm, Tranch, Pontypool. O.S. Mos. dition), 1363, 3967, 5169, 5261,5553, 6062, 727(962, 8255, 8552, 8867, 9159. (39.5 acres).

Fach Farm and Penypant Farm as shewn verged plan attached to application.

sguborwen, Hafod Owen, Cravo Farms as shown ed on plan attached to application

hiwgmair Uchaf edged blue. y-Caeau edged green. -Rhos-y Bedd edged brown. Grumlin Farm edged yellow. Farm edged orange marked 'F'.

part of Coedcae Watkin Daffyd. igravog Farm. coloured green on plan.

No. ana date of note	Notes	No. and date of note	Notes
	See dete 1 on Sheet 1 of the Section		
	· · · 2 · · · · · · · ·	Sec. 21	
Sec. 1.	· · · · · · · · · · · · · · ·		
10	in the second in the	A. 2	
X 913		161 3	
	· · · · · · · · ·		
	······································		
	• • • • • • • • • •		
	a se of a sea a se a		
	a region in a second		
			THE REPORT
		1.00	
		100 75 -	



NOTE: This section contains the registration of every right of common registered under the Act as exercisable over the whole or any part of the land described in the land section of this register unit.

Register of RIGHTS over Control

RIGHTS SECTION-Sheet No. 5

1	2	3	4 .	5
No. and date of entry	No. and date of application	Name and address of every applicant for registration, and the capacity in which he applied	Particulars of the right of common, and of the land over which it is exercisable	Particula the right
27	30	The registration at.	entry N'C. I above whech was d	Làper
6-10-86	28-6-68		the following modifications:	
			or sketp read 302 ewes and the	l ^
			the d'ewes and for howes and	
		302 units one ewe .	uth her l'ambis counting as on	<u>e uni</u>
		of cattle counting a	s five whits over the whole of	the
	· · · · · · · · · · · · · · · · · · ·	register unit.		
		·	d "Rhepowy Ganol Farm aberca	m Mo
28	\$103	The registration at	entry NO. & above which was	dis
6-10-80	28.2.68		ull the following modificate	
		In column A for"	RSC skeep read 197 euro we	61
			ses or HC cattle or ever and	
		together to a limi	t of 197 units one eve and he	<u>(la</u>
		_ imit and one for	t of 1977 units one live and he is or one head of carttic cours is described in this register	ting
		whole of the lan	I described in this register	unit
29	104	The registration at	entry NO. 3 about which was owell the following mortific "IT Cake panal Cambo per	disi
6 12-86	28.2.68	30 Ce September 1980	o with the following model	icati
		2 - The way to be	"In alce is and Comba the	at "

Registration authority Guent

Register unit No. C.L 25

Edition No.

See Overleaf for Notes

Printed in the UK for HMSO, Dd.8837916 2M 12/8

سيدار المتعلية محمدتني lars of the land (if any) to which ht is attached uted becane on 60 cattle N (* 10 Korse or one head one and Ka BARRED COM 12 acres. cane Ocatl 6-0 loand or catt countiny as one m.60 clo 1 une became 0.1 61 ever with the $\langle \rangle$

C.R. Form 3 NOTE: This section contains the registration of every right of common registered under the Ac exercisable over the whole or any part of the la described in the land section of this register up

Register of RIGHTS OVEL COMMON

RIGHTS SECTION-Sheet No.

1	2	3 Name and address of every applicant for	4	5
No. and date of entry	No. and date of application	registration, and the capacity in which he applied	Particulars of the right of common, and of the land over which it is exercisable	Particular the right i
		or 13 Roses or 13 cat	the or ewes and for horses a.	d/o
			eve with ler lambs courts	
		done kend of cattle	counting as find units and	te
		the whole of the la	I comprised in this regist	el un
30	105	He registration at e	ntry NO. H above being die	sule
6-10-80	<u>28.2.68</u>	September 1980 subje	et & the following modeling	ation
			I lambs and weather rea	
			right cattle or ever and/or A	
			e owe with keilambo count	1
		of one kead of cattle	e counting as fire units o	<u>ver 1</u>
		comprised in this re	gister wit of which the Tre	LoCE.
		are not the register	red owner Cholumn H)	
31	106	He and that in at	entry No. 5 above being dies	to
6-10-85	<u> </u>		sect to the following mode	
			chiding lambs Rad "236.e.	
			forals or H8 cartle or eves	
			of 236 units one cure with	
			lead of cattle counting as	

Registration	authority
--------------	-----------

I GUCUT

f	
١ct	as
lаг	ıd
nit	•

Register unit No. C & 25

Edition No.

See Overleaf for Notes

Printed in the UK for RMSD, Dd.8837916 2M 12/84

ars of the land (if any) to which t is attached x cattle togetker to unit and 0 Konst di ove.1 ~ 1 a 300 ON secant Nelt M. 9 IRO RUCO un todet SAA one 56 20 n A 10 60 on Joil recard hnal tions Can 6 DED tur me itne (as an and purphing unit, and 15

J

NOTE: This section contains the registration of every right of common registered under the Act as exercisable over the whole or any part of the land described in the land section of this register unit.

Register of RIGHTS OVER COMMON

RIGHTS SECTION—Sheet No. 7

-	-1			1.
1 No. and date of entry	2 No. and date of application	3 Name and address of every applicant for registration, and the capacity in which he applied	4 Particulars of the right of common, and of the land over which it is exercisable	5 Particula the right
		and fern one, that a	art of the land comprised i	nz
		the Instees of the	Panarei Estate are not there	gist
32	10.7	The registration at a	the following mode facation	ted
6-10-81-	28-2-68	September 1981 with	Lace following mode fication	-1
	-		Juding lamber read "HER	
			198 horses or 98 cattle a en	
		together to a limit.	of 1488 units one eve with k	i ka
		and one torse or one	Lead of cattle counting as	fine
		tuskes oner that sa	A of the land comprised in over Estate are not the regio	K
		Instead of the Han	over totate are not the regio	tere
33	108	He registration at e	ntry No. 7 above being diopi	led
610.86	28-2-68	September 1980 me	the the following modeficate landing lambs read "275 sp	ions
		"For " 500 skeep in	leding lambs read "275 of	keep
		"10 cattle" read "or	57 horses or 59 cattle or en	ves
		together to a limit	of 245 mits one end with to	c la
		and one horse or one	Read of cuttle counting as for	ut i
		for all that part of	the land comprised in this re	Eigent
		Tristees of the flanare	I hatate are not the requetered	Car
		,	y T	

Registration authority Unit Register unit No. C 4 25 Edition No. See Overleaf for Notes Printed in the UK for HMSO, Od.8837916 2M 12/ lars of the land (if any) to which the sattached > rejusto unit of a $\mathcal{O}_{\mathcal{O}}$ bolumn 20 CON DN 30 CE Scaml to un antes) isco and a cat .nd 3 ting as one - () drve Cu all m 0.20 where 20 C., Kolunn H 0 OLLYN 30 6 account ON O catt an as one x (2-5) unil Zul (Hustes and unit all kQ which UNG termin H 601

NOTE: This section contains the registration of every right of common registered under the Act as exercisable over the whole or any part of the land described in the land section of this register unit.

Register of RIGHTS OVER COMMON

RIGHTS SECTION-Sheet No. 8

1	2	3	4	5
No. and date of entry	No. and date of application	Name and address of every applicant for registration, and the capacity in which he applied	Particulars of the right of common, and of the land over which it is exercisable	Particular the right i
34	109	The registration at en	try NO. 8 above which was di	2. pu
6.10.86	<u> 28 2 · 64</u>	September 1986		
35	110	The registration of in	try NO. 7 about which was des	- utco
6.10.86	28.2.68	September 1986 subje	at to the following reading	cate
		- For 800 skeep met	uding lamba read "708 eves	wit
		· · ·	s read or 142 forses or 140	
			ter to a limit of 708 units	
			and ruskes over the whole	a ^
		this register unit	(-Column H)	U
36a	1.1.1	The registration at a	atry NO. 10 above which was	lison
6.10.86	<u> 28 · 2 · 68</u>	30th September 1986	subject to the following mo	<u>difi</u>
	·	In Column 1 N	ead 10A and 10B	
		129 houses of 129 cal	the or two and for Korses a.	nd to
		5910 units one ewe un	it her lumbo counting as	one
		kead of cattle course	troas fuit unite and to ou	it. pu
ļ		whole of the land e	comprised in this requester	fine (

Registration authority GRENT Register unit No. C. L. 25 Edition No. See Overleaf for Notes Printed in the UK for HMSD, Dd.8837916 2M 12/84 lars of the land (if any) to which ht is attached on 30°C became word ted c.C 30 on CON 01 Dand 20/2) intro countine LUNG as Conception her am C N. ma cations Car 0-1 and along on AA thi Roon 201 uak Registration amendment: Entry no 30 represent by writing with 43 cane an water.

C.R.

every right of common registered under the Act as exercisable over the whole or any part of the land described in the land section of this register unit.

Register of RIGHTS WER Control

RIGHTS SECTION—Sheet No. 🤈

1 No. and date of entry	2 No. and date of application	3 Name and address of every applicant for registration, and the capacity in which he applied	4 Particulars of the right of common, and of the land over which it is exercisable	5 Particular the right i
366	111	In column 4 for 10B	read "to grouge Sciences with	the
6.10.86	28.2.86	cattle or entes and fo	choises and for cattle togeth	ei ta
			counting as one unit and on	1 (°)
<u></u>			to and to cut ruskes and f	
			register unit of which the	Trus
		are not the registe	ed owners	<u>·</u> .
		NE FLI		
37	<u> 112</u>		The following modelication	
010_00	<u>60% 00</u>		d lambo read "237 Euro un	
			Voi horses and for cattle ter	
			abs counting as one unit an	i.
	. <u> </u>	cattle counting as f	ive units and to cut pushed	and
			in this register whit of wh	ik n
		Estate are not the rec	jistered ounces. (bolumn H)	
20	· · · · · · · · · · · · · · · · · · ·		·	<u>k- 1 ·</u>
00	11:5	the registration on en	try NO. 12 about being desput	
<u>CIC 80</u>	<u> <u> <u> </u></u></u>	Be color in the bai	150 enter alun fallour o" No	1 " I
		for 10 cattle read	try NO. 12 above being dropu The following modification 150 ever plus follower, o" rea "or 36 hordes on 36 cattle or	01100
,	· · · · ·			*

GWENT

Register unit No. CARS

Edition No.

See Overleaf for Notes

Printed in the UK for HMSO, Dd.8837916 2M 12/8-

...... lars of the land (if any) to which at is attached 636.00×10 O DON Sounds one 0ofcalthe Kead Nol ene Da, stec 2 NOVE on 30 ce became anax 48 600 620 15t une me Carl SNO avi 1000 0 AC a M 30th became ANC 181 enco wit 65 and for koraco and 161

exercisable over the whole or any part of the land described in the land section of this register unit.

Register of RIGHTS OVER COMMON!

RIGHTS SECTION-Sheet No. 10

- · ·			· · · · · · · · · · · · · · · · · · ·	
1	2	3 Name and address of every applicant for	4	5
No. and date of entry	No. and date of application	registration, and the capacity in which he applied	Particulars of the right of common, and of the land over which it is exercisable	Particula the right
		cottin that the too f	incl of 181 units one eve welk	heil
	-		head of cattle countini as fi	1
		and one norse or one	land comprised in this requ	ta
		I Al Plance to to	are not the registered owne	
		of the flandored condice	are not are required owne	<u>} .</u>
39	n. 2 10	Monoint to do a	Full Da 12 ale a Reise de saut	
6.10.86		the registration at the	the following modifications	
<u>(~10 80</u>		September 1180 WULK	"550 sheep oncluding lambs"	
		li ha " 20 - HO	c"read" or 83 cattle" for"	10 p
			sand for caltle together to a	
			uting as one unit and one to	1
			sand to cut ruskes and fer	
		comprised in this NEL		ione.
		comprise on the real states Net		
HC	115	N/a cural than at	entry No. 14 above being diaper	Ar al
10-26	28.2.68	Kanta ligging 1991 and the	66 & Clairandilicational	
<u>Callise</u>	6.0 6. 00	September 1100 Werk	the following modifications:- 200 skeep Mad "152 leves 1	
		21 antto all his and	for horses and/or cattle loget	lo A
		Stande of ewes and	aunting as one unit and on	$\frac{\alpha}{\rho}$
		ent with ker com to a	aunung au one une and an	<u>-\</u>
		counter, as full unit	w over the whole of the hard e	chupy

.

-

GLOENT

Register unit No. C A 25 Edition No.

See Overleaf for Notes

Printed in the UK for HMSO, Dd.8837916 2M 12/8

lars of the land (if any) to which ht is attached thing a sone u Kan K a NIL A ait an 414 3 an Trustei. knaton 30 ce became HI evels with their or 83 forals Nea \mathfrak{O} 1136 Functo our ent cattle he a **Ø** mil o land on 30 60 Acam 31 Koral 200. lan 20 M limit of 152 units one 10 Ø cutt(KC C-CA ~21 usca. 1 kC 1.15

C.R.

.

.

NOTE: This section contains the registration of every right of common registered under the Act as exercisable over the whole or any part of the land described in the land section of this register unit.

Register of RIGHTS OVER COMMON

RIGHTS SECTION—Sheet No. //

1 No. and date of entry	2 No. and date of application	3 Name and address of every applicant for registration, and the capacity in which he applied	4 Particulars of the right of common, and of the land over which it is exercisable	5 Particular the right i
h-l	151	The registrations at e	ntries 15 16, 17 and 18 where have	tere d
6-10-86	6.5.68	30th September 1986.		
-	161	The registrations at ent	FLE. 19 20 21 22 23 24 and 25	where k
	6.5.68	cord on zoce Septer	Fier 19, 20, 21, 22, 23, 24 and 25	
	258			
	31.5.68	· · ·		<i></i>
	314			
	14.6.68			
	4/4			
	26.6.68			
	HIS	· · · · · · · · · · · · · · · · · · ·		
	26.6.68			
	481	· · · · · · · · · · · · · · · · · · ·		
	21-6-69			
	678			
	25.8.68			
	YRR			
	23-7-69			
	Y23_		•	
	2.3.7.69	•		

REGISTIATION AUDIONLY COUENT Register unit No. < \sim 25 Edition No. . Sec Overleaf for Notes Printed in the UK for HMSO, Dd.8837916 2M 12/8 lars of the land (if any) to which t is attached k were disputed became

Register of RIGHTS OVER CONTROL

RIGHTS SECTION-Sheet No. 1.2

.

1	2	3 Name and address of every applicant for	4	5.
No. and date of entry	No. and date of application	registration, and the capacity in which he applied	Particulars of the right of common, and of the land over which it is exercisable	Particul the right
	812		•	
	30.12.69	· · ·		-
- <u> </u>		<u></u>		
1+2	819	The remotion at e	ntry 26 about desputed be	can
6-10-86			following modefications!	
		In column to for	" 1. To grage 50 okec p and	30
			R. To graze ice skeep" read	to
			tof the land comprised in	this
43		Mrs. Maloney, Glanshon		CO
1 - 10- 86	(Part)	Farm Newbridge	lambs or 96 hopes or 96 cattle	
			or a combination of stack to a	
			lemet of 1441 units, one sure with	
	·		tor lambs counting as one unit	
			and one hope or one head of	
			to Cut musice and from over the	
		-	whole it the bend trapped in the	

REALIST UNIT.

ct	as
lan	d
nit	

GWENT

Register unit No. C. L. 25

Edition No.

Sec Overleaf for Notes

.

Printed in the UK for HMSO, Dd.8837916 2M 12/84

----lars of the land (if any) to which it is attached and on 30 th September attle and right to cut cuelo and uc and C LLL トゥト Form Newbredg anshor 97 and

Register of Rights Over Common

RIGHTS SECTION-Sheet No. 13

الم د معر

~...~~

1	2	3 Name and address of every applicant for	4	5
No. and date of entry	No. and date of application	registration, and the capacity in which he applied	Particulars of the right of common, and of the land over which it is exercisable	Particulars the right is
44 16/10/86	III (part)	Mr & Mrs Marland	To graze 155 ewes with their lambs or 33 horses or 33 cattle or a combination of such stock to a limit of 155 units, one ewe with her lambs counting as one unit and one horse or one head of cattle counting as 5 units and to cut rushes and fern over the whole of the land described in the register unit	Hafod F
45 15/10/03 46		Howard Oakley Vicary 60 Gwyddion Road, Crumlin	To graze 310 ewes with their lambs or 63 cattle or 63 horses or ewes and/or horses and/or cattle together to a limit of 310 units, one ewe with her lambs counting as one unit and one horse or one head of cattle counting as five units and to cut rushes and fern over the whole of the land comprised in this register unit	Farm, M
15/10/03		Edward Andrew Hallet and Anne Janet Lamont	To graze 101 ewes with thier lambs or 20 cattle or 20 horses or ewes and/or horses and/or cattle together to a limit of 101 units, one ewe with her lambs counting as one unit and one horse or one head of cattle counting as five units	Blaeng u Blaengw Near Cr 25.36 a
7 1/03/06		David Leslie Lewis Rhyswg Fawr Farm, Cwmcarn	To graze 286 ewes with their lambs "read" or 48 horses or 48 cattle or ewes and/or horses and"or cattle together to a limit of 286 units one ewe with her lambs counting as one unit and one horse or one head of cattle counting as five units and to cut fern and rushes over that part of the land comprised in ths register unit of which the Trustees of the Llanover Estate are not the registered owners	Part of Cwmcarr
8 1/03/06		Gareth Thomas Roberts of Cefn Rhyswg Farm, Rhyswg Fawr, Cwmcarn, Crosskeys	To graze 202 ewes with their lambs or 40 horses or 40 cattle or ewes and/or horses and/or cattle together to a limit of 202 units one ewe with her lambs counting as one unit and one horse or one head of cattle counting as five units and to cut fern and rushes over that part of the land comprised in this register unit of which the Trustees of the Llanover Estate are not the registered owners	Part of Cwmcarn

Registration authority Gwent

Register unit No. CL25

Edition No.

Sec] Overleaf for Notes

irs of the land (if any) to which is attached

Fach Farm, Abercarn (34 acres)

formerly part of Blaengwrney Mynydd Maen, Near Crumlin acres

garney Farm (formerly gwrney Farm), Mynydd Maen, Crumlin acres

of Rhyswg Fawr Farm, rn · ·

of Rhyswg Fawr, Farm, rn

Registration Authority

TORFAEN COUNTY BOROUGH COUNCIL

LAND NOTES

[Copy Entry] Sheet 1 of 1

Entry Number	Entry Date	Land Notes
1	18-Dec-69	The unrestricted right for Mr. David Francis, Waun Wern Caravan Park, Albion Road, Pontypool, the owner or occupiers of O.S. No. 1300 or their successors in title to pass and repass over the tracks coloured yellow on the plan annexed to the application No. 762
2	30-Jun-70	The objection No. 7 of the British Steel Corporation, The Croft, Queens Square, Ebbw Vale, dated 4 June 1979 is noted in respect of the registrations in this section.
3	31-Jul-70	Richard Hanbury-Tenison, Pontypool Park Estate, Pontypool notes his rights and interests as Lord of the Manor over the land described in this Register Unit.
4	12-Nov-70	The objection No. 122 of Mr. R. H. Hanbury-Tenision, Pontypool Park Estate, Pontypool, Mon. dated 30 September 1970 is noted in respect of entry No. 1 in this Section.

Registration Authority

TORFAEN COUNTY BOROUGH COUNCIL

LAND SECTION [Copy Entry] Sheet 1 of 1 Unit Number **CL26** Description of the land, reference to the register map, registration particulars, etc. Number and Date of Entry 1 The tract of about 688 acres called EDLOGAN COMMON in the parishes of PANTEG, LLANFRECHFA UPPER AND ABERCARN 30 September Marked with a green verge line inside the boundary on Sheet 49 of the Register Map and distinguished by the number of this register unit. 1967 The registration Entry No. 1 being undisputed became final 1st October 1970. 2 This registration unit became final on 30 July 1986 subject to the exclusion of the land referred to in objection No. 7 by British Steel Corporation. 30 July 1986

OWNERSHIP NOTES [Copy Entry] Sheet 1 of 1

Registration Authority

TORFAEN COUNTY BOROUGH COUNCIL

Entry Number	Entry Date	Ownership Notes
1	12-Nov-70	The objection No. 123 of Mr. R.H. Hanbury-Tenison Pontypool Park Estate, Pontypool dated 30 September 1970 is noted in respect of entry No. 2 in thes section.
		(Objection withdrawn).

OWNERSHIP SECTION

[Copy Entry] Sheet 1 of 1

Registration Authority

TORFAEN COUNTY BOROUGH COUNCIL

Unit Number Number and Date of Entry	r CL26 Number and Date of Application	Name and address of person registered as owner	Particulars of land to which registration applies
1	478	Richard Hanbury Tenison, Pontypool Park Estate, Pontymoile, Pontypool, Mon.	Ownership claimed over part of the land described in this register unit, coloured red.
16 August 1968	26 June 1968		
2	793	Jesse Robert Rennie, Twatley Manor, Malmesbury, Wilts.	Ownership claimed over the whole of the land described in this register unit.
02 January 1970	5 December 196		This registration has been withdrawn on instruction from the Trustee in Bankruptcy of Mr. Rennie. The Registration at enty No. 2 above is in conflict with the Registration at Entry No. 1 above in the ownership section of the Register of Common Land. Register Unit No. C.L. 26 and each of the registrations is to be treated as an objection to the other to the extent of the conflict.
			The registration at entry No. 1 above being undisputed became final on 1 October 1070

RIGHTS NOTES [Copy Entry] Sheet 1 of 1

Registration Authority

TORFAEN COUNTY BOROUGH COUNCIL

Entry Number	Entry Date	Rights Notes
1	30-Jun-70	Every objection to the registration of any land comprised in this Register unit has effect as an objection to any registration (whenever made) under Section 4 of the Commons Registration Act 1965 of any rights over that land.
2	12-Nov-70	Every objection to the registration of any land comprised in this Register Unit has effect as an objection to any registration (whenever made) under Section 4 of the Commons Registration Act 1965 of any rights over that land.

RIGHTS SECTION [Copy Entry] Sheet 1 of 10

Registration Authority TORFAEN COUNTY BOROUGH COUNCIL Unit Number CL26

Unit Numb	er CL26			
Number nd Date of Entry	Number and Date of Application	Name and address of every applicant for registration and the capacity in which he applied	Particulars of the right of common and of the land over which it is exercisable	Particulars of the land (if any) to which the right os attached
1	124	Thomas John Evans, the Darren, Upper	To graze:	The Darren, Upper Race, Pontypool, Mon
18/03/1968	15/03/1968	Race, Pontypool, Mon.	45 sheep and 2 cows, over the whole of the land described	5 acres.
		Owner/Tenant	in this register unit.	Jacies.
			C	Holding No. 60/900/0461/(003)
		See entry No. 29		
2	130	Ernest Edmund Vimpany, Yew Tree Farm,	To graze:	Yew Tree Farm, Upper Cwmbran, Cwmbran, Mon.
09/04/1968	03/04/1968	Upper Cwmbran, Mon	-	
		Owner/Occurier	160 sheep including lambs, 6 ponies, 6 cattle, over the	24 acres
		Owner/Occupier	whole of the land described in this register unit.	Holding No. 60/109/1013
		See entry No. 29	Sheet No. ST 29 NE	
3	131	G. Harry Fisher, Little Green Meadow Farm,	To graze:	Little Green Meadow Farm, Upper Cwmbran, Mon.
09/04/1968	03/04/1968	Upper Cwmbran, Mon.		
		Tenant	68 ewes, cattle, horses, goats, pigs if rung and geese, over the whole of the land described in this register unit.	23.5 acres
		Tenant	the whole of the fand described in this register that.	Holding No. 60/109/0015
		See entry No. 30	Sheet No. ST 29 NE	
4	132	Edwin Nicholls, Cefn-Llwydd, Penyrheol,	To graze:	Cefn-Llwydd Farm Penyrheol, Pontypool, Mon
09/04/1968	03/04/1968	Nr. Pontypool, Mon.		
		Owner	170 sheep and lambs, 4 cattle over the whole of the land described in this register unit.	13 acres
		Owner	ucsentoeu in uns register unit.	Holding No. 60/107/19
		See entry No. 31	Sheet Nos. ST 29 NE	

Unit Numb	er CL26				
Number nd Date of Entry	Number and Date of Application	Name and address of every applicant for registration and the capacity in which he applied	Particulars of the right of common and of the land over which it is exercisable	Particulars of the land (if any) to which the right os attached	
5	133	William Edward Gibbon, Blaendare Farm,	To graze:	Blaendare Farm, Upper Race, Pontypool, Mon.	
09/04/1968	03/04/1968	Upper Race, Pontypool, Mon. Tenant	250 sheep, 20 cattle, 6 ponies, over the whole of the land described in this register unit.	71 acres	
		See entry No. 31	Sheet No. ST 29 NE	Holding No. 60/0107/0009	
6	134	Mr. D. Fitzgerald, Frys Cottage, Penyrheol, Pontypool, Mon.	To graze:	Frys Cottage, Penyrheol, Pontypool, Mon.	
09/04/1968	03/04/1968	Owner	5 cattle, 2 horses, 2 pigs, 12 gees, right to cut bracken over the whole of the land described in this register unit.	3 acres	
		See entry No. 31	Sheet No. ST 29 NE	Holding No. 60/107/99	
7	135	Hannah Jones, Capel Llwyd Farm, Penyrheol, Pontypool, Mon.	To graze:	Capel Llwyd Farm, Penyrheol, Pontypool, Mon.	
09/04/1968	03/04/1968	03/04/1968 Penyrneol, Pontypool, Mon. Owner/Occupier	300 sheep and lambs, 20 cattle and calves, 5 ponies over the whole of the land described in this register unit.		
		See entry No. 31	Sheet No. ST 29 NE		
8	136	William John James, Hill Farm, Penyrheol, Pontypool, Mon	To graze:	Hill Farm, Penyrheol, Pontypool, Mon.	
09/04/1968	03/04/1968	05/04/1900	Owner/Occupier	320 ewes including lambs, 20 cattle, 6 horses, 6 pigs, 12 geese, right to cut bracken, over the whole of the land	31.5 acres
		See entry No. 31	described in this register unit.	Holding No. 60/0107,0017	
		500 011 9 10. 51	Sheet No. ST 29 NE	Little Penyrheol Farm	
9	137	William Ruggott Reece, 33 Grosvenor Place, Sebastopol, Pontypool, Mon	To graze:	Dorren Wood	
09/04/1968	03/04/1968	Tenant	100 sheep including lambs, cattle, over the whole of the land described in this register unit.	19 acres	
		See entry No. 32	Sheet No. ST 29 NE	Holding No. 60/107/0092	

Number and Date of Entry	Number and Date of Application	Name and address of every applicant for registration and the capacity in which he applied	Particulars of the right of common and of the land over which it is exercisable	Particulars of the land (if any) to which the right os attached
10	154	Philip Ivor Lloyd, Gelli Gravog Farm, Upper Cwmbran, Cwmbran, Mon.	To graze:	Gelli Gravog Farm, Upper Cwmbran, Mon.
06/05/1968	06/05/1968	Tenant	500 sheep over the whole of the land described in this register unit.	
		See entry No. 32	Sheet No. ST 29 NE	
11	165	David John Price	To graze:	Ysguborgoed Farm, Penyrheol, Pontypool, Mon.
06/05/1968	06/05/1968	Ysguborgoed Farm, Penyrheol, Pontypool Owner/Occupier	200 sheep including lambs and 4 cattle over the whole of the land described in this register unit.	17.962 acres .
		See entry No. 33	Sheet No. ST 29 NE	Holding No. 60/107/23 (See entries 26-28) Mr. L.J. Thomas, Whitehall, Penyrheol has rights of Common over 5.19 acres attached to Ysguborgoed Farm, Penyrheol.
12 10/05/1968	169	Gladys Skinner, Mountain Road Farm, Upper Cwmbran, Mon.	To graze:	Mountain Road Farm, Upper Cwmbran, Cwmbran, Mon.
10/03/1908	09/05/1968	Owner/Occupier	calves, over the whole of the land described in this register	Now Heol Mynydd Farm, Upper Cwmbran, Cwmbran, Mon.
		Now T.N. John,	unit.	O.S. Nos. 91 - 1.615, 92 - 1.309, 90 - 1.976,
		Now T.N. John, Y.P.R. John. Heol Mynydd Farm, Upper Cwmbran, Mon.	Sheet No. ST 29 NE	92 - 1.309, 90 - 1.976, 184 - 1.415, 185 - 0.185
		See entry No. 33		
13 10/05/1968	170 09/05/1968	Sidney T. Davies, Penyrheol Farm, Penyrheol, Pontypool, Mon.	To graze:	Penyrheol Farm, Penyrheol, Pontypool, Mon.
		Owner/Occupier	3 ponies, 150 sheep including lambs and 5 cattle including calves, over the whole of the land described in this register unit.	
		See entry No. 33	Sheet No. ST 29 NE	

Number nd Date of	Number and Date of	Name and address of every applicant for registration and the capacity in which he	Particulars of the right of common and of the land over which it is exercisable	Particulars of the land (if any) to which the right os attached
Entry	Application	applied		
14 10/05/1968	175	William Henry Bradford, New Farm, Penyrheol, Pontypool, Mon.	To graze:	New Farm, Cwrdy, Greenway, Cwm Farm Land
10/03/1908	10/05/1968	Owners - New Farm, Cwrdy & Greenway	20 cattle 400 breeding ewes and followers, 12 horses, right to cut rushes and bracken, over the whole of the land	112.5 acres
		Tenant - Cwm Farm land Owners - Pontypool Park Estate	described in this register unit.	198 - 0.212, 197 - 4.082, 199 - 1.386, 200 - 5.181,
		See entry No. 34	Sheet No. ST 29 NE	181 - 4.698, 183 - 0.497, 182 - 0.231 pt; 174 - 3.118,
		2		175 - 1.961, 176 - 0.628, 178 - 2.110, 148 - 1.990,
				149 - 3.960, 169 - 4.959 172 - 2.265, 173 - 0.877
				147 - 4.000 approx. 168 - 5.316, 39 - 3.700,
				108 - 3.310, 39 - 3.700, 171 - 0.495, 201 - 3.380, 202 - 2.860, 42 - 0.974,
				43 - 6.698, 71 - 0.611,
				557 - 6.764, 102 - 22.468, 147 - 21.640
15 10/05/1968	176 10/05/1968	Ernest John Bradford, Mountain Air Inn, Penyrheol, Pontypool, Mon	To graze:	Mountain Air Inn, Penyrheol, Pontypool, Mon
	10,00,1900	Owner	20 ewes and followers, 6 ponies, right to cut bracken and rushes, over the whole of the land described in this register	2 acres
		See entry No. 35	unit.	O.S. Sheet (1920 Edition) 13 - 1.518
			Sheet No. ST 29 NE	14 - 0.316
16	224	Bernard Powell, "Maesyron", Cwrdy Road, Griffithstown,	To graze:	"Maesyron", Cwrdy Road Griffithstown, Pontypool, Mon. NP 5AQ AND Sunny Bank, Griffithstown and Artillery Field,
28/05/1968	27/05/1968	Pontypool, Mon. NP4 5AQ	5 horses, 15 cows, 50 sheep, 10 pigs (when running), 10 geese and 50 poultry, over the whole of the land described	Penyrheol by tenancy from the Park Estate.
		Owner of right and Tenant of Park Estate,	in this register unit.	27.610 acres
		Pontypool	Sheet No. ST 29 NE	O.S. Nos. 1, 2, 3, 37, 38, 729.
		See entry No. 35		

Unit Numb				
Number nd Date of Entry	Number and Date of Application	Name and address of every applicant for registration and the capacity in which he applied	Particulars of the right of common and of the land over which it is exercisable	Particulars of the land (if any) to which the right os attached
17	288	Ella Roberts, Top Cwm Farm, Cwmynyscoy, Pontypool, Mon.	To graze:	Top Cwm Farm, Cwmynyscoy, Pontypool, Mon.
13/06/1968	11/06/1968	Tenant	60 ewes, 10 cattle, 30 ponies, over the whole of the land described in this register unit.	20.5 acres
		See entry No. 36	Sheet No. ST 29 NE	Holding No. 60/107/0013
18	289	Harold Graham Williams, Race House Farm, Blaendare, Pontypool, Mon.	To graze:	Race House Farm, Blaendare, Pontyool, Mon.
13/06/1968	11/06/1968	Tenant	30 cattle, 120 sheep, 30 ponies over the whole of the land described in this register unit.	71.01 acres
		See entry No. 36	Sheet No. ST 29 NE	1963 Edition. O.S. Nos. 0028, 2736, 8323, 8338, 8216, 6714, 1218, 8777, 0072, 7571, 6938
19 10/07/1968	379 21/06/1968	Messrs. James Edward Cocker & Islwyn John Illtydd Cocker, Maesgwyn Farm, Upper Cwmbran, Mon. Joint Owners	To graze: 350 sheep and lambs, 10 cattle, right to cut bracken over the whole of the land described in this register unit.	Maesgwyn Farm lies between the Monmouth-Brecon Canal at Five Locks on its Eastern Boundary and the Mountain Air Inn on its Western Boundary and part is tenanted by the Pontnewydd Golf Club.
			Sheet No. ST 29 NE	Approx 125 acres in total
		See entry No. 37		O.S.M. Nos. Sheets XXIII- 6, 7d, 11. O.S.M. Nos. 14a, 84, 96/7/8/9, 32, 37, 74/5/6/7, 164/5/6/7/9, 179/4/6/7/8/9, 236/9/40, 242/43.
20	596	Albert Robert Cocker, Glyn Bran Farm, Upper Cwmbran, Mon.	To graze:	Glyn Bran
14/08/1968	01/07/1968	Owner/Occupier of Farm.	300 sheep & lambs, 5 cattle, right to cut bracken or rushes, over the whole of the land described in this register unit.	139 acres
		Sub-tenant of land. See entry No. 37	Sheet No. ST 29 NE	O.S. Nos. 523, 522, 521, 520, 470, 409, 511, 513, 515, 519, 509, 510, 516, 484, 483, 517. Land Mountain Road Nos. 482, 475, 476, 477, 480, 479.
				Grazing License No. 485 Known as Ebbw Forest, Upper Cwmbran, Cwmbran, Mon.

Unit Numb	er CL26			
Number and Date of Entry	Number and Date of Application	Name and address of every applicant for registration and the capacity in which he applied	Particulars of the right of common and of the land over which it is exercisable	Particulars of the land (if any) to which the right os attached
21 05/02/1969	700 29/01/1969	Donald Reginald Stokes and Charles Robert John Stokes and Dennis George Stokes trading as Stokes Bros., Blaendare View,	To graze: 50 sheep and 6 cattle over the whole of the land described	Blaendare View, Cwmlickey, Pontypool, previously known as Thatch Cottage, Cwmlickey.
		Blaendare, Cwmlickey, Pontypool, Mon. Owner/Occupier	in this register unit. Sheet No. ST 29 NE	9.5 acres Pt. 50 O.S. 1920 Edition
		See entry No. 38		
22 07/02/1969	701 05/01/1969	John Lewis Yem, Penyrheol Farm, Penyrheol, Griffithstown, Pontypool, Mon.	To graze:	Penyrheol Farm, Penyrheol, Griffithstown, Pontypool, Mon.
01102/1909	05/01/1909	Owner	70 breeding ewes, 30 followers, 8 head cattle over the whole of the land described in this register unit.	O.S. Nos. 589 - 2.025, 587 - 1.500, 588 - 1.266, 594 - 0.407, 596 - 1.089,
		See entry No. 39	Sheet No. ST. 29 NE	595 - 1.579, 598 - 1.089, 595 - 1.579, 598 - 1.065, 597 - 0.968, 599 - 1.131, 602 - 2.741, 601 - 2.227, 609 - 5.373, 608 - 7.912, 611pt - 2.000, 677pt - 2.323
23	724	The Secretary of State for Wales per Forestry	To graze:	
20/08/1969	23/07/1969	Commission, Churchill House, Churchill Way Cardiff.	200 sheep over the whole of the land described in this register unit.	
		See entry No. 40	с -	

Unit Numb	er CL26			
Number and Date of Entry	Number and Date of Application	Name and address of every applicant for registration and the capacity in which he applied	Particulars of the right of common and of the land over which it is exercisable	Particulars of the land (if any) to which the right os attached
24 02/01/1970	822 31/12/1969	Mr. R.H. Hanbury-Tenison, Pontypool Park Estate, Park Estate Office, Pontymoile, Pontypool, Mon. Owner See entry No. 40	 To graze: 68 ewes, cattle, horses, goats, pigs if rung and geese over the whole of the land described in this register unit. 100 sheep and lambs, 7 cattle and calves, 2 ponies over the whole. 100 sheep including lambs, cattle over the whole . 500 sheep over the whole. 200 breeding ewes and followers, 10 cattle, 6 horses. The right to cut rushes and bracken over the whole. 5 horses, 15 cattle, 50 sheep over the whole. 60 ewes, 10 cattle, 30 ponies over the whole 30 cattle, 120 sheep, 30 ponies over the whole. 	 Little Greenmeadow Farm. Capel Llwyd Lands. Darren Wood. Gellygravog Farm. Cwm Farm Lands. Sunnybank Lands and Artillery Field, Penyrheol. Top Cwm Farm, Cwmynyscoy. Race House Farm.
25 18/12/1969 	761 06/11/1969 165	David Francis, Waun Wern Caravan Park, Albion Road, Pontypool Owner See entry No. 40 Registration amendment entry No. 11	To graze: 50 sheep and 2 horses over the whole of the land described in this register unit.	Ordnance Enclosure No. 1300(1966 Edition) at Penyrheol and as edged red on plan attached to application.
04/05/1988 27 04/05/1988	06/05/1968 165 pt. 06/05/1968	Mr. D.J. Price Ysguborgoed, Penyrheol	To graze: 155 sheep and 3 head of cattle over the whole of the land described in this register unit	

Unit Number CL26						
Number and Date of Entry	Number and Date of Application	Name and address of every applicant for registration and the capacity in which he applied	Particulars of the right of common and of the land over which it is exercisable	Particulars of the land (if any) to which the right os attached		
28 04/05/1988	165 pt. 06/05/1968	Mr. R.J. Thomas, Whitehall, Penyrheol.	To graze:			
0 1/00/ 1/00	00/03/1700		45 sheep and 1 head of cattle over the whole of the land described in this register unit.			
29	124	The registrations at entries 1 and 2 above, which were disputed, became final 30 July				
04/05/1988	15/03/1968	1986				
29	130	As above				
04/05/1988	03/04/1968					
30	131	The registration at entry 3 above, which was				
04/05/1988	03/04/1968	disputed, became void on 30 July 1986				
31	132	The registrations at entries 4, 5, 6, 7, 8,				
04/05/1988	03/04/1968	above, which were disputed, became final on 30 July 1986				
31	133	As above				
04/05/1988	03/04/1968					
31	134	As above				
04/05/1988	03/04/1968					
31	135	As above				
04/05/1988	03/04/1968					
31	136	As above				
04/05/1988	06/11/1969					
32	154	The registrations at entries 9 and 10 above,				
04/05/1988	06/05/1968	which were disputed, became void on 30 July 1986				

Unit Numb	er CL26			
Number and Date of Entry	Number and Date of Application	Name and address of every applicant for registration and the capacity in which he applied	Particulars of the right of common and of the land over which it is exercisable	Particulars of the land (if any) to which the right os attached
32 04/05/1988	137 03/04/1968	The registrations at entries 9 and 10 above, which were disputed, became void on 30 July 1986		
33 04/05/1988	169 09/05/1968	The registrations at entries 11, 12, 13 above , which were disputed, became final on 30 July 1986		
33 04/05/1988	170 09/05/1968	The registrations at entries 11, 12, 13, above which were disputed, became final on 30 July 1986		
33 04/05/1988	165 06/05/1968	The registrations at entries 11, 12, 13, above, which were disputed, became final on 30 July 1986		
34 04/05/1988	175 10/05/1968	The registration at entry 14 above, which was disputed, became final on 30 July 1986, with the following modifications:	To graze: 14 cattle, 275 breeding ewes and followers and 8 horses.	
35 04/05/1988	176 10/05/1968	The registrations at entries 15 and 16 above, which were disputed, became final on 30 July 1986		
35 04/05/1988	224 27/05/1968	As above		
36 04/05/1988	288 11/06/1968	The registrations at entries 17 and 18 above, which were disputed, became void on 30 July 1986		
36 04/05/1988	289 11/06/1968	As above		
37 04/05/1988	596 01/07/1968	The registrations at entries 19 and 20 above, which were disputed, became final on 30 July 1986		

Unit Numb	er CL26			
Number and Date of Entry	Number and Date of Application	Name and address of every applicant for registration and the capacity in which he applied	Particulars of the right of common and of the land over which it is exercisable	Particulars of the land (if any) to which the right os attached
37	379	The registrations at entries 19 and 20 above,		
04/05/1988	21/06/1968	which were disputed, became final on 30 July 1986		
38	700	The registration at entry 21 above which was		
04/05/1988	29/01/1969	disputed, became void on 30 July 1986.		
39	701	The registration at entry 22 above which was		
04/05/1988	05/01/1969	disputed, became final on 30 July 1986		
40	761	The registration at entries 23, 24, 25 above,		
04/05/1988	06/11/1969	which were disputed, became void on 30 July 1986		
40	724	The registrations at entries 23, 24, 25, above		
04/05/1988	23/07/1969	which were disputed, became void on 30 July 1986		
40	822	The registrations at entries 23, 24, 25, above		
04/05/1988	06/11/1969	which were disputed, became void on 30 July 1986		

Registration Authority

TORFAEN COUNTY BOROUGH COUNCIL

LAND SECTION Unit Number CL 27 Description of the land, reference to the register map, registration particulars, etc. Number and Date of Entry The tract of about 293.0 acres called MAGNA PORTA COMMON in the parish of LLANVIHANGEL LLANTARNAM 1 30 September Registered by the Registration Authority without application 1967 Marked with a green verge line inside the boundary on Sheets 49 and 58 of the register map and distinguished by the number of this register unit.

The registration at entry No. 1 above, being undisputed became final on 1 October 1970. 2

09 December

1970

[Copy Entry] Sheet 1 of 1

Printed 08 March 2022

OWNERSHIP SECTION

[Copy Entry] Sheet 1 of 1

Registration Authority

TORFAEN COUNTY BOROUGH COUNCIL

Unit Number CL 27

Unit Number	• CL 27		
Number and Date of Entry	Number and Date of Application	Name and address of person registered as owner	Particulars of land to which registration applies
1	449	The Public Trustee, Kingsway, London W.C.	Ownership claimed over the whole of the land described in this register unit.
		2 (As Trustee under Part IV of Schedule I to the Law of Property Act 1925).	The Trustees c/o Messrs. Colborne Coulman & Lawrence, Solicitors, Victoria Chambers, Clytha Park Road Newport
16 August 1968	26 June 1968		The Registration at entry No. 1 above being undisputed became final on 1st October 1970

RIGHTS NOTES [Copy Entry] Sheet 1 of 1

Registration Authority

TORFAEN COUNTY BOROUGH COUNCIL

Unit Number CL 27

Entry Number	Entry Date	Rights Notes
2	14-May-68	Note made in the Register of change of name of tenant.
		Tenant - M.D. Willis

RIGHTS SECTION [Copy Entry] Sheet 1 of 3

Registration Authority TORFAEN COUNTY BOROUGH COUNCIL Unit Number CL 27

Unit Numb				
Number nd Date of Entry	Number and Date of Application	Name and address of every applicant for registration and the capacity in which he applied	Particulars of the right of common and of the land over which it is exercisable	Particulars of the land (if any) to which the right os attached
1 18/10/1967	33 03/07/1967	Vivian Loftus Francis Atwell, Llanderfal Farm, Cwmbran.	To graze: 20 cattle, 100 sheep, 4 horses	Llanderfel Farm, Cwmbran
		Owner	being the whole of the land comprised in this register unit. Sheet SY 29 NE (Provisional Edition)	
2	75	Reginald Clarence Marks, Garnwen Farm, Upper Cwmbran, Mon.	To graze:	Garnwen Farm, Upper Cwmbran, Mon
09/02/1908	08/02/1968	08/02/1968 Upper Cwmbran, Mon. Owner	200 ewes and 3 ponies over the whole of the land described in this register unit.	-
		Now Gordon Williams.	Sheet No. ST 29 SE (Provisional Edition) ST 29 NE (Provisional Edition)	Holding No. 60/35/4. O.S. Nos. 7, 9, 10, 11, 12, 13, 15, 16, 17, 19, 25, 26, 27, 28 29, 30, 38, 39.
3 06/05/1968	152 06/05/1968	Philip Ivor Lloyd, Gelli Gravog Farm, Upper Cwmbran, Cwmbran, Mon.	To graze: 100 sheep over the whole of the land described in this	Gelli Gravog Farm, Upper Cwmbran, Mon
		Tenant	register unit.	
			Sheet Nos. ST 29 NE ST 29 SE	
4	162	Ciril Cousins, Penllangwyn, Cwmbran, Mon.	To graze:	Penllangwyn Farm, Cwmbran, Mon
06/05/1968	06/05/1968	Owner	200 breeding ewes and 10 cattle, over the whole of the land described in this register unit.	55 acres
			Sheet Nos. ST 29 NE ST 29 SE	Holding No. 60/35/2

Unit Numb	er CL 27			
Number and Date of Entry	Number and Date of Application	Name and address of every applicant for registration and the capacity in which he applied	Particulars of the right of common and of the land over which it is exercisable	Particulars of the land (if any) to which the right os attached
5	263	David Henry Baldwin, Graig-Llywarch Farm, Henllys, Cwmbran, Mon.	To graze:	Graig-Llywarch Farm, Henllys, Cwmbran, Mon.
05/06/1968	30/05/1968	Owner	200 sheep over the whole of the land described in this register unit.	42 acres
			Sheet Nos. ST 29 NE ST 29 SE	O.S. Nos. 88, 89, 90, 149, 150, 153, 154, 155, 156, 157, 157A, 86, 158, 159
6	290	Gwilliam Eric Mercy, Upper House Farm, Henllys,	To graze:	Upper House Farm, Henllys, Cwmbran, Mon.
13/06/1968	11/06/1968	Cwmbran, Mon. NP4 4HZ	100 sheep and followers over the whole of the land described in this register unit	21 acres
		Owner	Sheet Nos. ST 29 NE	Holding No.60/35/1702
			ST 29 SE	Sheets XXIII - 14 98 - 1.681, 99 - 1.499, 141 - 0.440, 142 - 1.985
				142 v - 3.025, 143 - 0.590 143 - 0.762, 147 - 7.125
				148 - 1.609, 151 - 0.853, 152 - 2.706, 161 - 1.612, 162 - 0.140
7 15/08/1968	637 01/07/1968	David Augustus Squire, Ty Canol Farm, Cwmbran, Mon.	To graze:	Ty Canol Farm, Cwmbran, Mon.
15/08/1908	01/07/1908	Owner	50 sheep, right to piscary, right to shoot, over the whole of the land described in this register unit.	35 acres
			Sheet Nos. ST 29 NE	Ordnance Survey Nos. Edition of 1920 XXIII.10
			ST 29 SE	140 - 1.927, 138 - 2.585, 137 - 2.706, 134 - 2.832
				164 - 2.414, 167 - 3.436, 135 - 2.055, 136 - 0.707 128 - 2.661, 127 - 0.415,
				128 - 2.661, 127 - 0.415, 168 - 4.745, 169 - 3.229, 180 - 3.593, 170 - 1.692

Unit Numb	er CL 27			
Number nd Date of Entry	Number and Date of Application	Name and address of every applicant for registration and the capacity in which he applied	Particulars of the right of common and of the land over which it is exercisable	Particulars of the land (if any) to which the right os attached
8 02/01/1970	820 31/12/1969	Mr. R.H. Hanbury-Tenison, Pontypool Park Estate, Park Estate Office, Pontymoile, Pontypool, Mon. Owner	To graze: 100 sheep over the whole of the land described in this register unit.	Gellygravog Farm, Upper Cwmbran. REGISTRATION AMENDMENT Registration 8 replaced by entries 13 and 14
9 02/01/1970	831 31/12/1969	Mr. T.J. Richardson, The Buildings Farm, Llandegveth. Owner/Occupier	To graze: 150 sheep including lambs, 15 cattle, 10 ponies over the whole of the land described in this register unit. The right to cut fern.	The Graig, Upper Cwmbran 27 acres O.S. Nos. 1700, 1817, 1534, 1933, 2829, 4547
10 09/12/1970		The registrations at entries 1 to 6 inclusive being undisputed, became final on 1st October 1970		
11 04/05/1980		The registrations at entries 7 to 9 inclusive being undisputed became final on 1st August 1972		
12 02/03/1990		The registration at entry No. 8 above is replaced by entries 13 and 14		
13 02/03/1990	820pt	Mr. Richard Hanbury-Tenison	To graze: 56 sheep over the whole of the land described in this register unit.	Gelligravog Farm 41 acres
14 02/03/1990	820pt	Mr. T. Coed & Miss D. Jones	To graze: 44 sheep over the whole of the land described in the register unit.	Gelligravog Farm 31.92 acres

Registration Authority

TORFAEN COUNTY BOROUGH COUNCIL

Unit Number CL 28

Number and	Description of the land, reference to the register map, registration particulars, etc.
Date of Entry	

[Copy Entry] Sheet 1 of 1

07 October 1980

LAND SECTION

The land edged red is subject to protection under Section 9 of the Commons Registration Act 1965

In pursuance of Section 8 (2) of the Commons Registration Act 1965, the Commons Commissioner has directed that Eagle Star Insurance Company Ltd whose registered office is situated at : 1 Threadneedle Street, London E.C. 2 be registered as the owner of the land known as Mynydd Henllys Common with the exception of the land shown edged red on the plan marked G.D.S.I. on the plan attached to the Direction received from the Commons Commissioner.

09 December

1970

The Registration at entry No. 1 above being undisputed, became final on 1st October 1970

The tract of about 237 acres called MYNYDD HENLLYS COMMON in the parishes of HENLLYS and LLANFIHANGEL LLANTARNAM

30 September 1967 Marked with a green verge line inside the boundary on Sheets 49, 57, 58 of the Register Map and distinguished by the number of this register unit.

Registered by the Authority without application

OWNERSHIP SECTION

[Copy Entry] Sheet 1 of 1

Registration Authority

TORFAEN COUNTY BOROUGH COUNCIL

Unit Number CL 28

Unit Number Number and Date of Entry	CL 28 Number and Date of Application	Name and address of person registered as owner	Particulars of land to which registration applies
1 11 July 1968	400 25 June 1968	Eagle Star Insurance Co. Ltd., Eagle Star House, 1	Part of the land described in this register unit shown in red on plan attached. Sheet Nos. ST 29NE, ST 29SW, ST 29SE
2 16 August 1968	569 28 June 1968	Trustees of Llanarth Estate, per W.J. Vaughan Llan	Ownership claimed over the whole of the land described in this register unit, coloured pink Entry No. 2 removed on 20 April 1970 at request of the Trustees of Llanover Estate (See file CL28 No. 569)
3		See Ownership notes	

RIGHTS SECTION [Copy Entry] Sheet 1 of 4

Registration Authority TORFAEN COUNTY BOROUGH COUNCIL Unit Number CL 28

Unit NumberCL 28						
Number and Date of Entry	Number and Date of Application	Name and address of every applicant for registration and the capacity in which he applied	Particulars of the right of common and of the land over which it is exercisable	Particulars of the land (if any) to which the right os attached		
1 06/05/1968	153 06/05/1968	Philip Ivor Lloyd Gelli Gravog Farm Upper Cwmbran, Mon. Tenant	To graze - 100 sheep over the whole of the land described in this Register Unit. Sheet Nos. ST29NE ST29SW ST29SE	Gelli Gravog Farm, Upper Cwmbran		
2 14/05/1968	196 14/05/1968	Thomas Philip Saunders Pensarn Farm, Henllys, Cwmbran, Mon. Tenant Note of new tenant: M.D. Willis	To graze - 600 hill ewes over the whole of the land described in this Register Unit. Sheet Nos. ST29NE ST29SW ST29SE	Penheolybadd-fach Farm, Henllys, Cwmbran. 57.5 acres .		
3 05/06/1968	239 29/05/1968	Edward David Lewis Maesmawr Farm Risca, Newport Mon. Owner	To graze: 250 sheep over the whole of the land described in this register unit. Sheet Nos. ST 29NE ST 29SW ST 29SE	Maesmawr Farm Risca Mon 117 acres or thereabouts		

Unit Numb	ber CL 28			
Number nd Date of Entry	Number and Date of Application	Name and address of every applicant for registration and the capacity in which he applied	Particulars of the right of common and of the land over which it is exercisable	Particulars of the land (if any) to which the right os attached
4	264	David Henry Baldwin	To graze:	Craig Llwywarch Farm, Henllys,
05/06/1968	30/05/1968	Craig Llywarch Farm		Cwmbran
		Henllys, Cwmbran, Mon.	200 sheep over the whole of the land	
			described in this register unit.	42 acres
		Owner		
			Sheet Nos. ST 29NE ST 29SW	
			ST 295 W ST 29SE	
			51 2752	
5	278	Richard Patrick Crimmins	To graze:	Blaen-y-Cwm Farm, Henllys, Cwmbran
13/06/1968	10/06/1968	Blaen-y-Cwm Farm	, and the second s	
10,00,1900	10/00/1900	Henllys, Cwmbran, Mon.	300 sheep over the whole of the land	44 acres.
			described in this register unit.	
		Owner		Holding ref. No. 60/092/0073
			Sheet Nos. ST 29NE	
			ST 29SW	
			ST 29SE	
6	281	William Saunders	To graze:	Pant-yr-Yrfa Farm, Henllys, Cwmbran
13/06/1968	10/06/1968	Pant-yr-Yrfa Farm		
15/00/1908	10/00/1908	Henllys, Cwmbran, Mon.	300 sheep over the whole of the land	132 acres
			described in this register unit.	
		Owner		
			Sheet Nos. ST 29NE	
			ST 29SW	
			ST 29SE	

Unit Numb	er CL 28			
Number nd Date of Entry	Number and Date of Application	Name and address of every applicant for registration and the capacity in which he applied	Particulars of the right of common and of the land over which it is exercisable	Particulars of the land (if any) to which the right os attached
7	291	Gwilliam Eric Mercy, Upper House Farm	To graze:	Upper House Farm, Henllys, Cwmbran
13/06/1968	11/06/1968	Henllys, Cwmbran, Mon. Owner	100 sheep and followers over the whole of the land described in theis register unit.	21 acres
				Holding No. 60/35/1702 Map No. Mon. Sheets XXIII - 14
			Sheet Nos. ST 29NE	98 - 1.681, 99 - 1.499;
			ST 29SW	141 - O.440; 142-1.985;
			ST 29SE	142 - 3.029; 143 - 0.590;
				143 - 0.762; 147 - 7.125;
				148 - 1.609; 151 - 0.853;
				152 - 2.706; 161 - 1.612;
				162 - 0.140.
8 10/07/1968	375 21/06/1968	Mervin Maud Watts Cribarth Villa Farm	To graze:	Cribarth Villa, Risca, Mon
10/07/1908	21/00/1908	Risca, Mon	30 sheep, 16 cattle over the whole of the land described in this register unit.	22.5 acres Holding No. 60194
		Owner	uns register unit.	Holding 140. 00194
		Owiei	Sheet Nos. ST 29NE	
			ST 29SW	
			ST 29SE	
9	568	Trustees of Llanarth Estate, per:	To graze:	Land Twmbarlwm
15/08/1968	28/06/1968	William John Vaughan, 23a Gold Tops,	C C	
19,00,1900	20/00/1700	28/06/1968 Winnan John Valghan, 25a Gold Tops, Newport, Mon .	200 sheep over the whole of the land described in this register unit.	128 acres
		Owner of land		
			Sheet Nos. ST 29NE	
			ST 29SW	
			ST 29SE	
10	725	The Secretary of State for Wales per	To graze:	Tynyffynnon Farm and Pantgwyn Farm
21/08/1969	23/07/1969	Forestry Commission,		as shown verged red on plan attached to the application.
		Churchill House	660 sheep over the whole of the land described in this	
		Churchill Way Cardiff	register unit.	

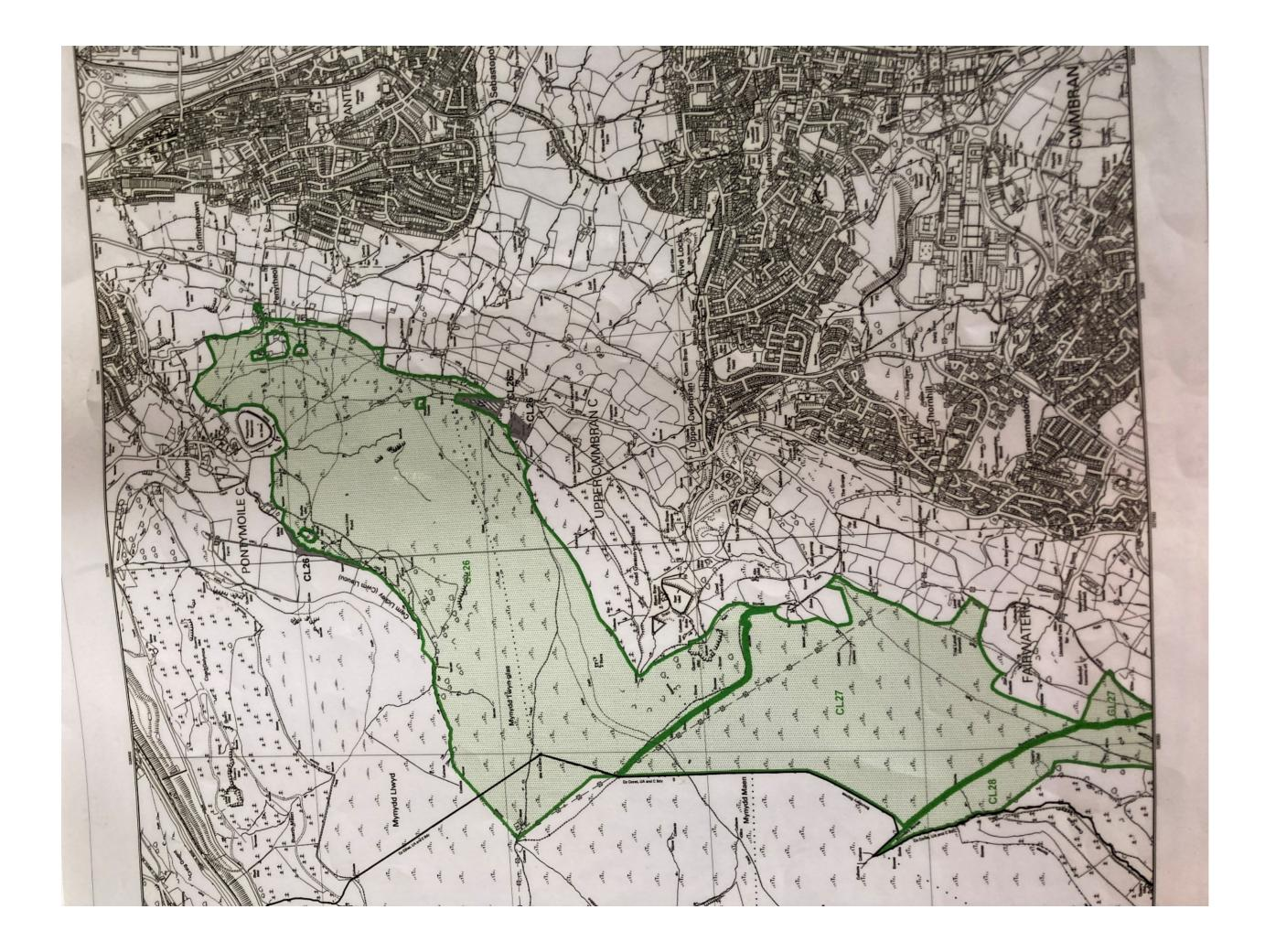
Unit Numb	er CL 28			
Number and Date of Entry	Number and Date of Application	Name and address of every applicant for registration and the capacity in which he applied	Particulars of the right of common and of the land over which it is exercisable	Particulars of the land (if any) to which the right os attached
11	818	Mr. R.H. Hanbury-Tenison,	To graze:	Gelligravog Farm, Upper Cwmbran
02/01/1970	31/12/1969	Pontypool Park Estate Park Estate Office Pontymoile, Pontypool, Mon.	100 sheep over the whole of the land described in this register unit.	
		Owner		
12		The registrations at entries 1 to 7 inclusive		
09/12/1970		being undisputed, became final on 1st October 1970		
13		The registrations at entries 8 to 11 inclusive,		
21/05/1980		being undisputed, became final on 1st August 1972		

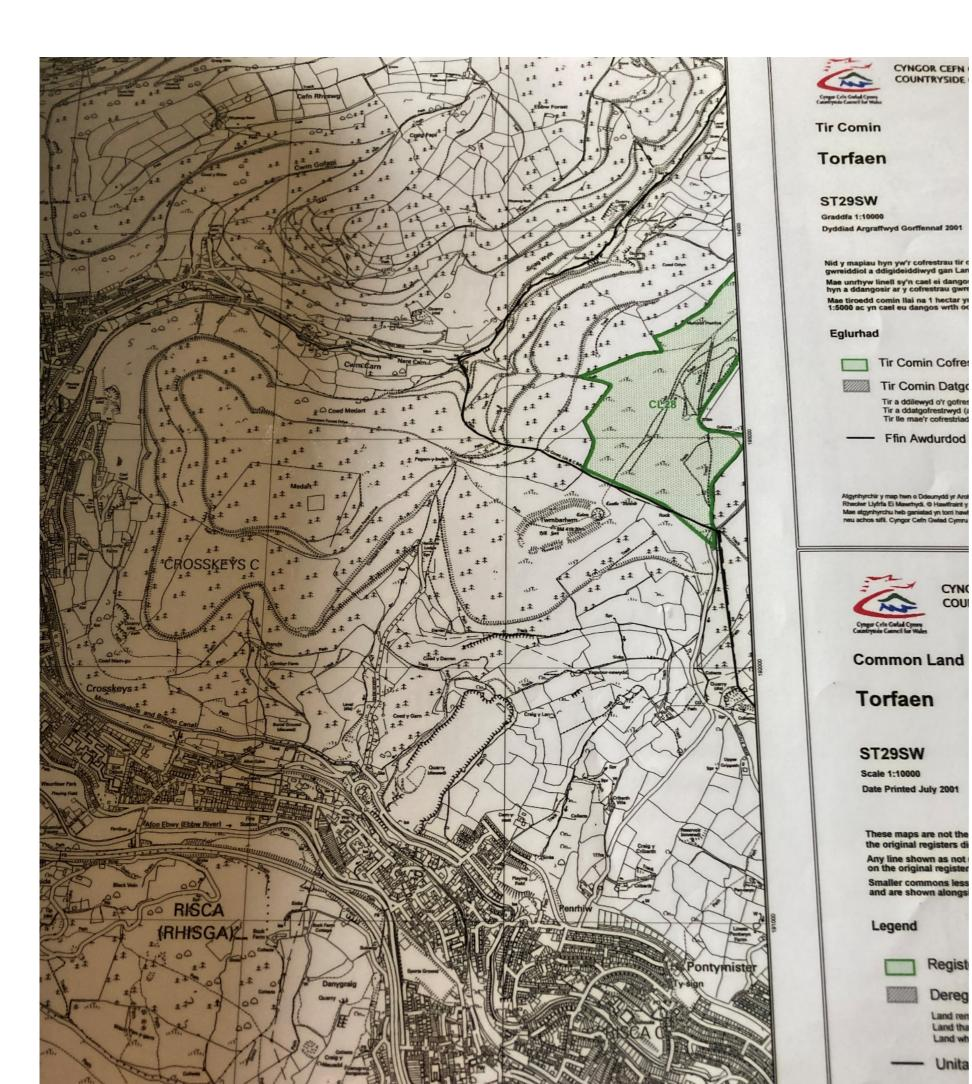




subject of the second s	3°06 24 3°06 W 24 3000 3000 1000 1000 1000 1000 1000 1000	
	22 ABERTILLERY CO CONS.	<section-header><section-header><section-header><section-header><section-header><section-header><section-header><section-header><section-header><section-header><section-header><section-header></section-header></section-header></section-header></section-header></section-header></section-header></section-header></section-header></section-header></section-header></section-header></section-header>
	s - B A467 Croskeys	ADJOINING SHERF ADJOINING SHERF SOURCE SHERF SOURCE STATE SOURCE STATE SOURCE STATE SOURCE SHERFS SOURCE STORE SOURCE STORE SOURCE STORE SOURCE STORE SOURCE STORE SOURCE STORE SOURCE SHERFS SOURCE STORE SOURCE STORE S
Ever 3000	10 Metres 10 Metres	Boundaries eographical County

no entendines as





ad yn torri h

CYNC COU

Regist

Dereg Land ren Land that Land wh Unita

